



ConservationTrack Wiki Site Contents

Home

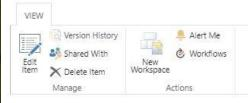
ConservationTrack Home

Restrictions Active Projects [001.00] CHARLES RIVER-CAMPBELL I B [001.01] ROCKY NARROWS I (TTOR) [002.00] ROCKY NARROWS II (TTOR) [003.00] ROCKY NARROWS III (TTOR) [004.00] FORK FACTORY BROOK (TTOR) [005.00] BROOKS WOODLAND I (TTOR) [006.00] CASTLE NECK RIVER-TOWNSEND REALTY TRUST I [007.00] CASTLE NECK RIVER-TOWNSEND REALTY TRUST II [008.00] BROOKS WOODLAND II (TTOR) [009.00] CASTLE NECK RIVER-SHURCLIFF [010.00] CASTLE NECK RIVER-J.INGELFINGER I [011.00] CASTLE NECK RIVER-SHURCLIFF (HEIGHAM) [012.00] CASTLE NECK RIVER-GOODALE (DUFFIELD) [012.01] CASTLE NECK RIVER-ECGA [012.02] CRANE WILDLIFE REFUGE I (TTOR) [013.00] CASTLE NECK RIVER-J.INGELFINGER II [014.00] CASTLE NECK RIVER-CLAPP [015.00] PROSPECT HILL (TTOR) [016.00] CASTLE NECK RIVER-RAYMOND [017.00] CASTLE NECK RIVER (NAVINS) [018.00] CASTLE NECK RIVER-F&E INGELFINGER [019.00] CASTLE NECK RIVER-TOWNSEND (ARGOSY TRUST) [020.00] CASTLE NECK RIVER-OSBORNE [021.00] BROOKS WOODLAND-MOORE (SILVESTRO)

Restriction Dashboard *

Projects Dashboard •

Restrictions - Brooks Woodland I (TTOR)



Property Contacts Issues Interaction Log Requests and Approvals Monitoring Reports

Property Summary

Restriction Name Brooks Woodland I (TTOR)

Restriction ID Number 005.00

Interest Type Conservation Restriction

Amended/Restated CR No

Building Rights None

Restriction Co-holder No

Restriction size (GIS/Survey Acreage) 6

Property Address 0 East Street, (see Notes on Directions)

Town(s) Petersham

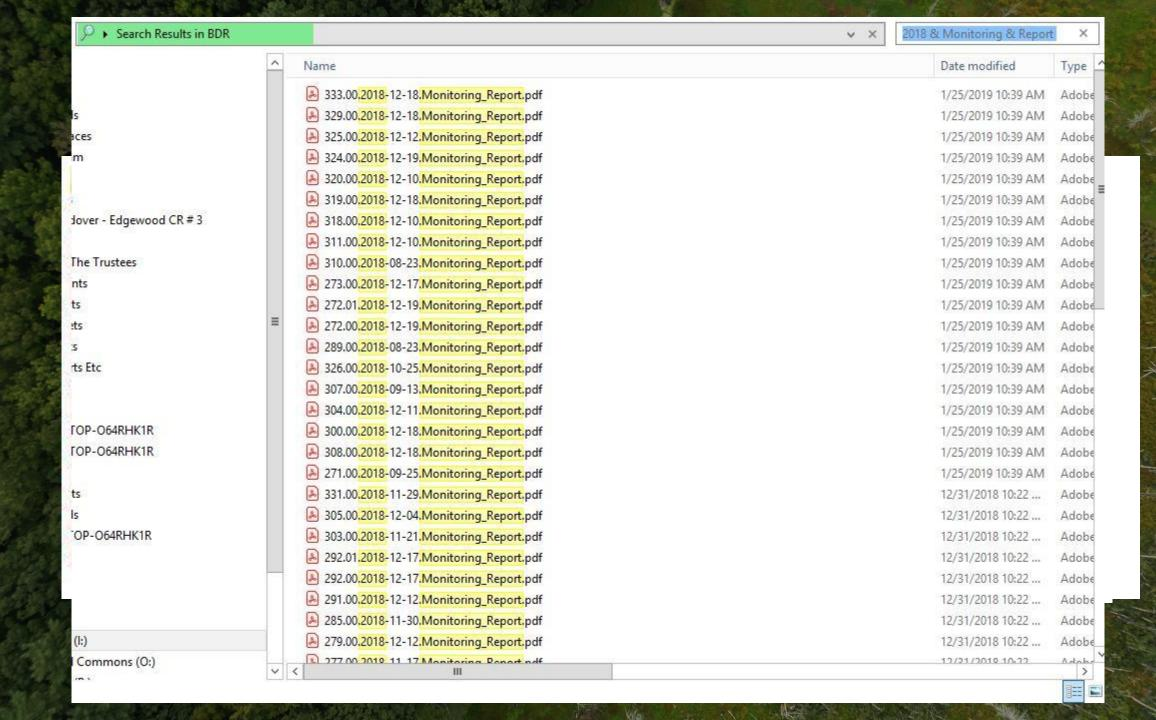
County Worcester

Notes on Directions Property is "landlocked" within Brooks Woodland Preserve,

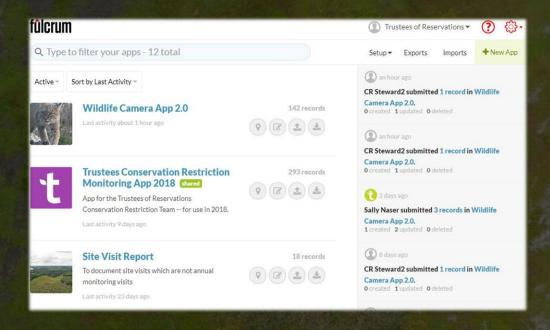
behind #108 East St.

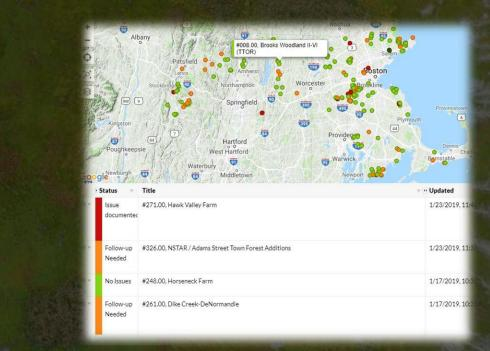
Property Description CR 05.00 is just south of East St. At more than 600 acres,

Brooks Woodland Preserve is the largest Trustees' property in the Central Region. The landscape is representative of north central Massachusetts, defined by rolling hills and river









Fulcrum data collection app





The Trustees of Reservations Conservation Restriction Monitoring Report

Brickyard (TTOR)

#105.00, Brickyard (TTOR)

Status	Follow-up Needed	
Property Information		
CR ID #	#105.00	
Combined report CR #(s)	NA	

41.37552291, -70.74413609

Property and Contact Details

Restriction Name

Property address	Brickyard Road	
Town	Chilmark	
CR Co-Holder	NA	
Legal Landowner	Massachusetts Land Conservation Trust	
Primary contact name(s)	Chris Kennedy	
Contact Email(s)	ckennedy@thetrustees.org	
Contact Phone Number(s)	Business(508-693-7662 x12)	
Contact Info Changes?	No	

Visit Contact Details

Who was contacted?	Chris Kennedy
By Whom?	Sally Naser
How were they contacted before the visit? (include all methods attempted and 'No Contact' if you did not have any exchange with CR representative)	By email
If contact was made before or during the visit, how substantive was it?	None
Did the owner or owner's representative:	Accompany monitor on part of visit

Landowner Feedback	Extensive land improvements ongoing. More split rail fencing to be installed around
	chimney. Anticipating high visitor numbers when the property is officially opened.

Photo Documentation

Man Made Change

Choose a Man Made Change or Area of Interest	Land clearing
Photos of Man Made Change or Area of Interest	



The Trustees of Reservations Conservation Restriction Monitoring Report

Photos of Man Made Change or Area of Interest





Latitude: 41.37782

Description of Man Made Change or Area of Interest	Trespassing from trustees path on to neighboring CR.	
Is this area in need of boundary clarification or investigation?	Yes	

Monitor Name	Michael Madole
Others on visit (Including Landowner/CR Representative - please state affiliation)	Sally Naser
Date of visit	2018-10-29
Weather Conditions	Sunny
Areas visited	Interior, Access points, Boundaries - some
Brief description of areas visited (if necessary)	From 150,00 to Brickyard
Time spent monitoring (in hours)	1.5
Did you see a possible violation or issue that needs CR staff review, or is any follow-up needed regarding the CR?	Yes
Choose the reason(s) for follow-up	Landowner Follow-up
Provide further description if necessary	Discuss next phases at Brickyard. Discuss encroachment mitigation onto CR 150.00



The Trustees of Reservations Conservation Restriction Monitoring Report

Signed 2018-10-29 17:37:47 UTC

Date signed 2018-10-29



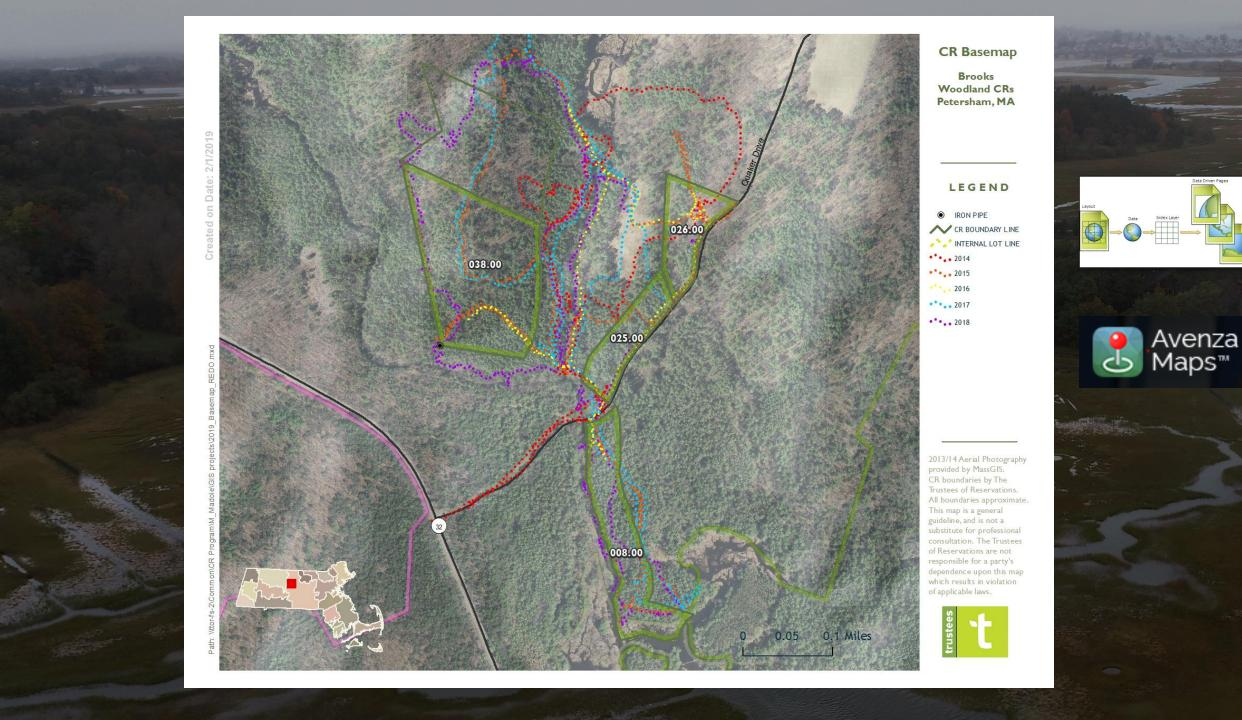


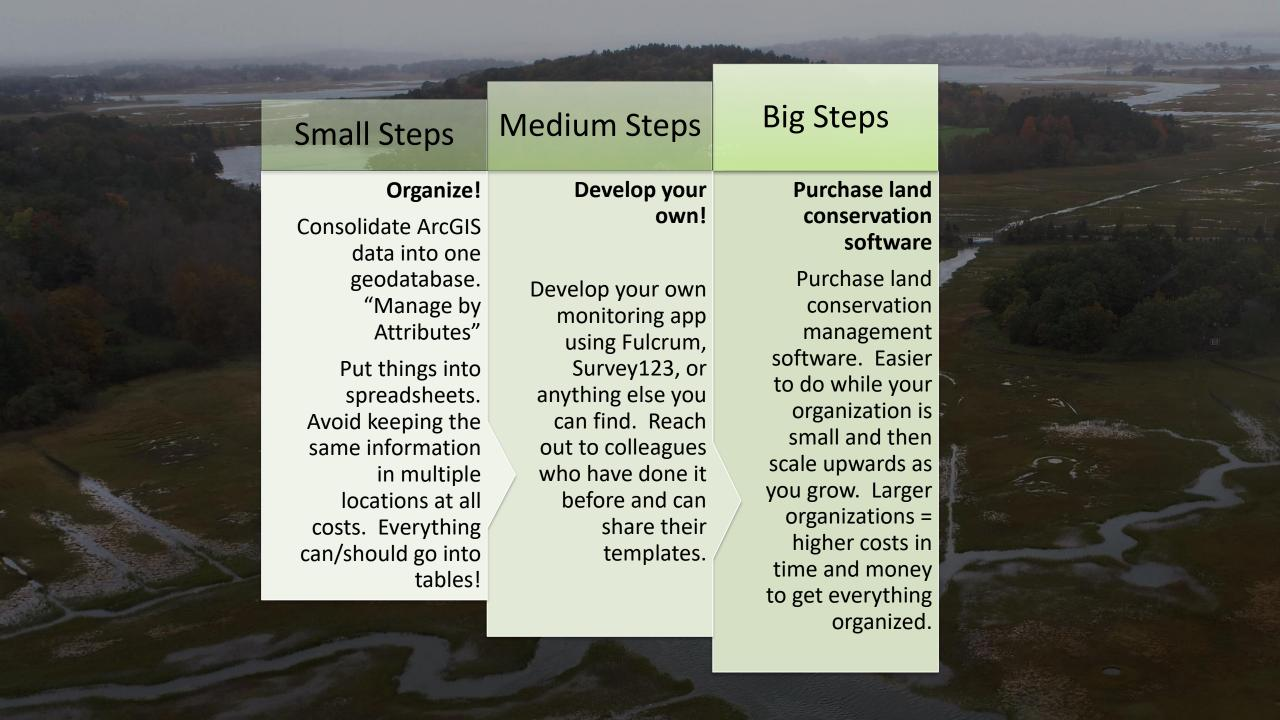
INSTANT Send emails when new Fulcrum records change status











Other Apps/Ideas:

GoCanvas: Yet another mobile data collection app. Looks pretty streamlined. Probably comparable to Fulcrum

<u>Survey123</u>: Works with GIS. A little less user-friendly to set up, and I'm not sure about importing data, but some organizations are using it successfully. Very good at collecting geodata. Plays well with your other Arc products.

KOBO Toolbox: Looks very similar to Fulcrum. Developed for humanitarian aid response. Very cool, though not user friendly.

Bulk Rename Utility: One of innumerable free file rename software programs. As much fun as it sounds to learn how to use, but worth every minute in the time you will save once you're dealing with big data.

(More basic – starting out / all volunteer)

Use Mail Merge in <u>Word / Excel</u> to start monitoring forms for each property so volunteers don't have to fill out landowner/property information that you already have in a table.

On that train of thought, become an Excel Hero in an hour by googling and watching "You suck at Excel", a video presentation by Joel Spolsky. I've watched it 3 times and learn something new every time.





canvas

Bulk Rename Utility

