

S V T Land Trusts and the MVP process



Land Protection




Participate and Advocate!

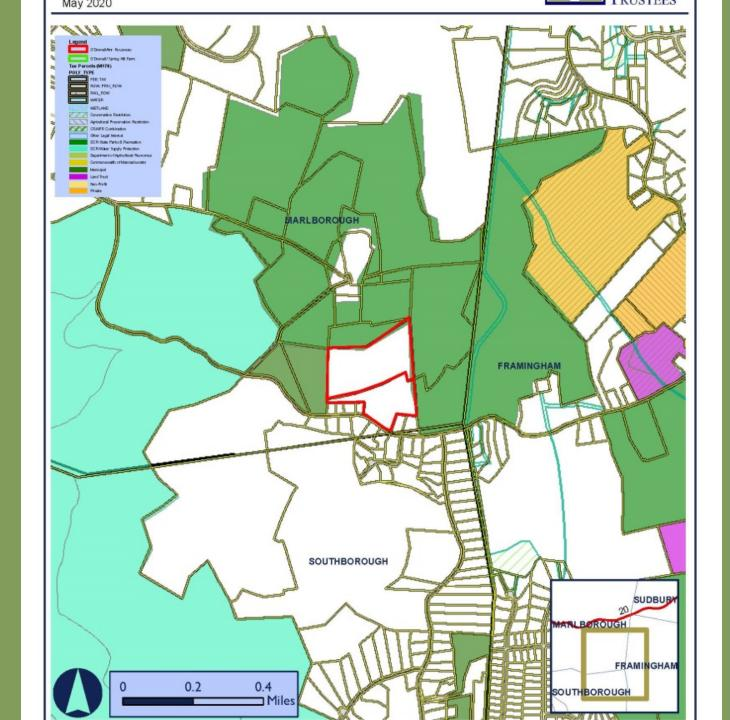


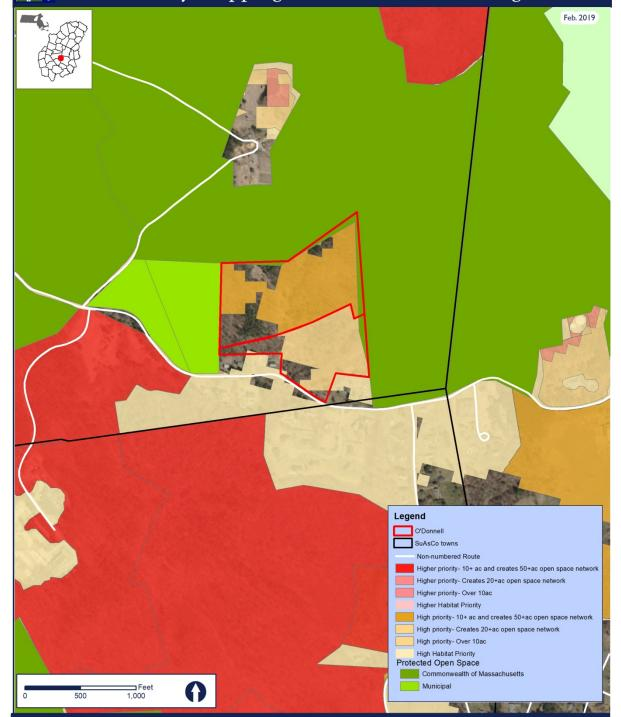
MVP Land Acquisition criteria

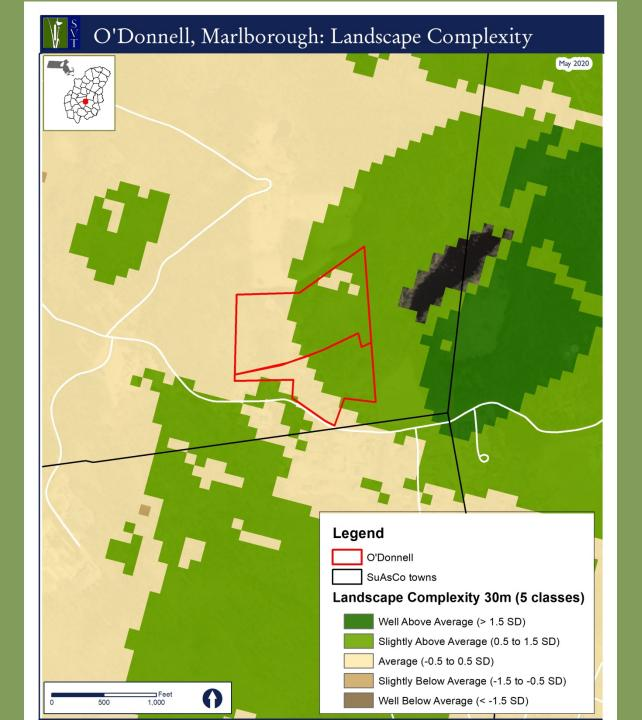
- Land or property acquisition is supported by the MVP
 Program in order to:
 - Implement green infrastructure projects or create new community green space
 - Preserve prime agricultural soils, provide natural flood storage, or deliver other eco-services
 - Accommodate a critical infrastructure or facility redesign or retrofit project

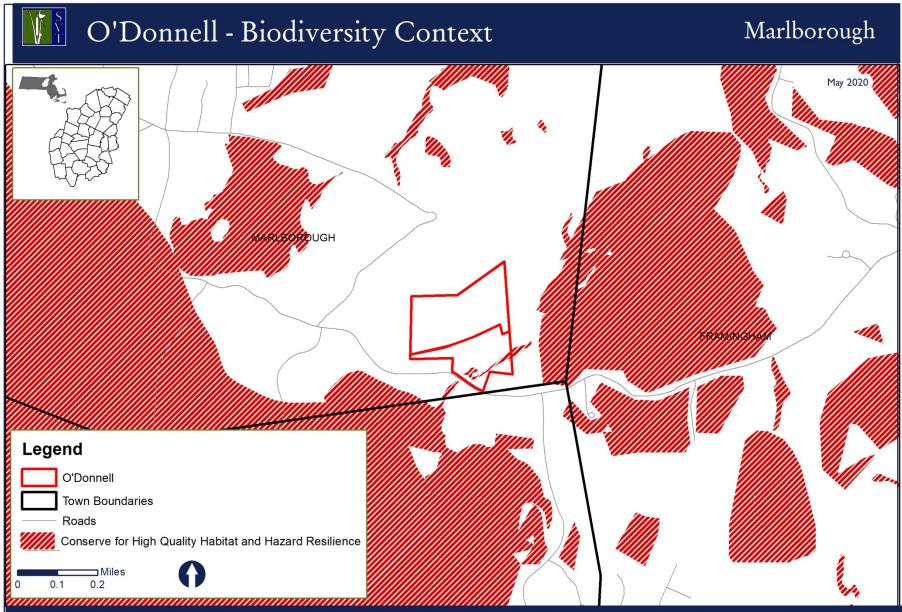


- NOTE: Property interests purchased with MVP funds:
- Must include a municipally-held interest in the property (e.g., holding the fee interest or the conservation restriction).
- May be used to relocate a critical facility or piece of infrastructure when:
 - The land to be purchased has been identified through a climate vulnerability assessment as an appropriate, resilient location for the facility or infrastructure, and
 - There is a plan in place to restore the ecological function of the current facility/infrastructure site.

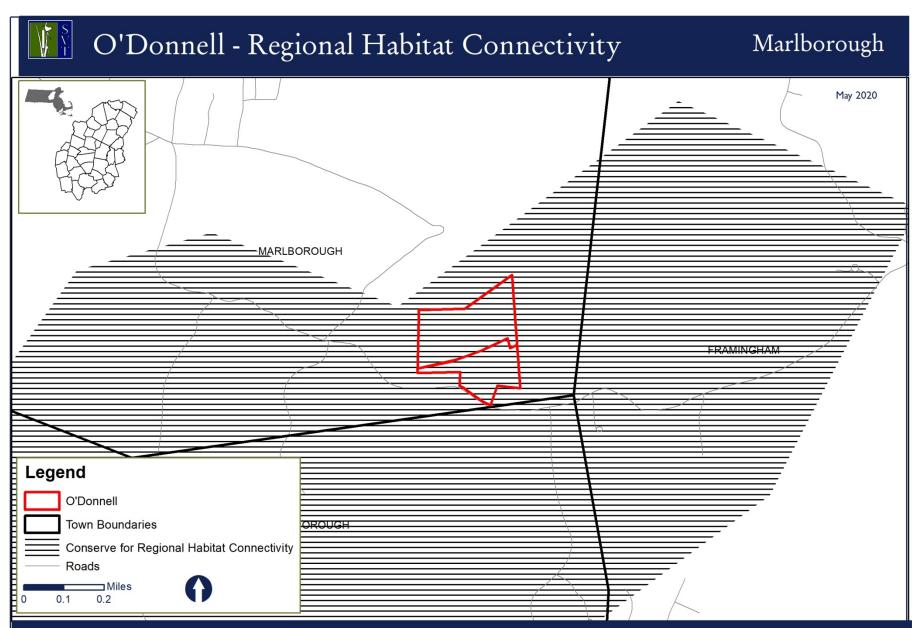




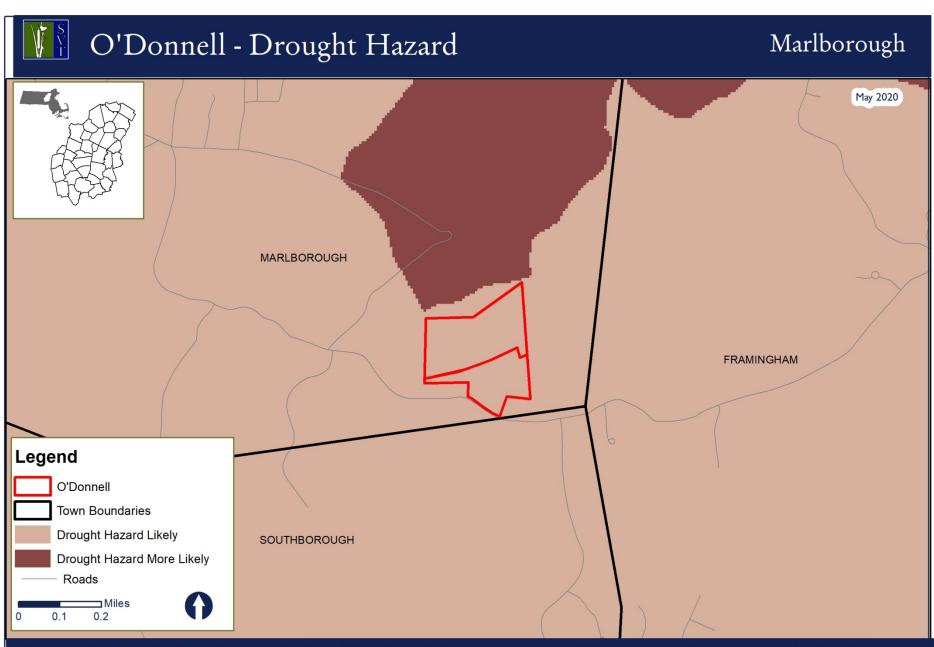




Map produced by Sudbury Valley Trustees. Data provided by Office of Geographic and Environmental Information (MassGIS), Commonwealth of Massachusetts Executive Office of Energy and Environmental Affairs. This map should be used for reference only. Boundary lines are approximate. Sudbury Valley Trustees - 18 Wolbach Road - Sudbury, MA 01776 - 978-443-5588 - web@svtweb.org - www.svtweb.org



Map produced by Sudbury Valley Trustees. Data provided by Office of Geographic and Environmental Information (MassGIS), Commonwealth of Massachusetts Executive Office of Energy and Environmental Affairs. This map should be used for reference only. Boundary lines are approximate. Sudbury Valley Trustees - 18 Wolbach Road - Sudbury, MA 01776 - 978-443-5588 - web@svtweb.org - www.svtweb.org

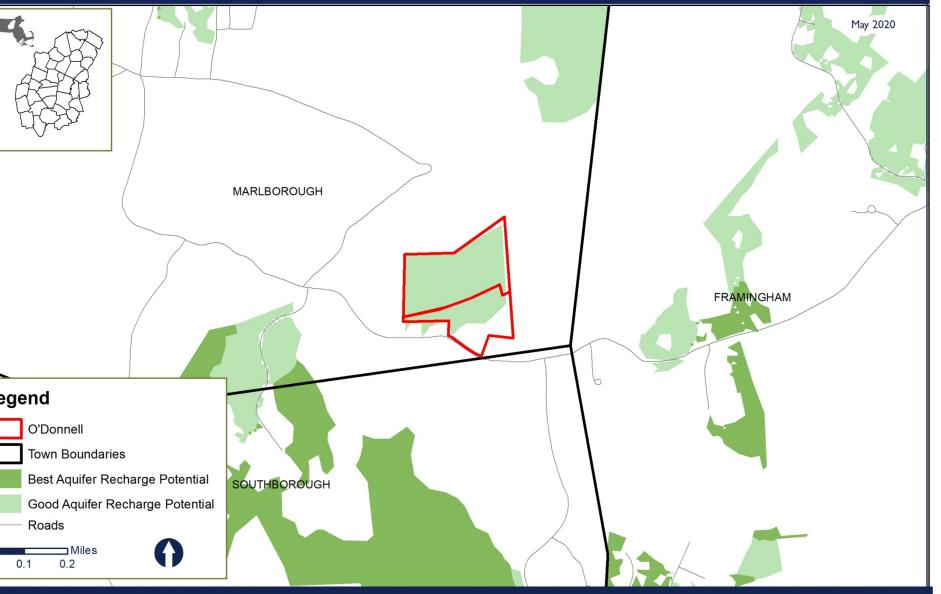


Map produced by Sudbury Valley Trustees. Data provided by Office of Geographic and Environmental Information (MassGIS), Commonwealth of Massachusetts Executive Office of Energy and Environmental Affairs. This map should be used for reference only. Boundary lines are approximate.

Sudbury Valley Trustees - 18 Wolbach Road - Sudbury, MA 01776 - 978-443-5588 - web@svtweb.org - www.svtweb.org

O'Donnell - Drought Resilience

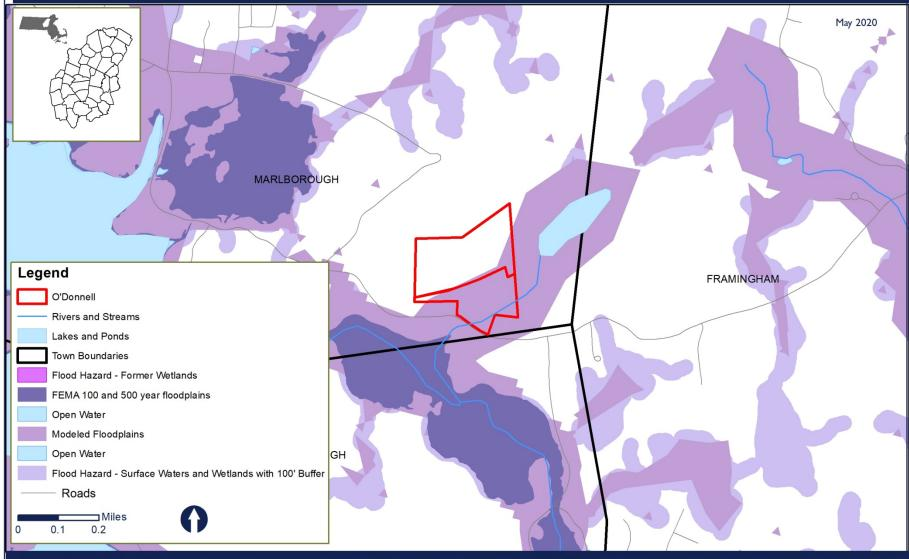
Marlborough



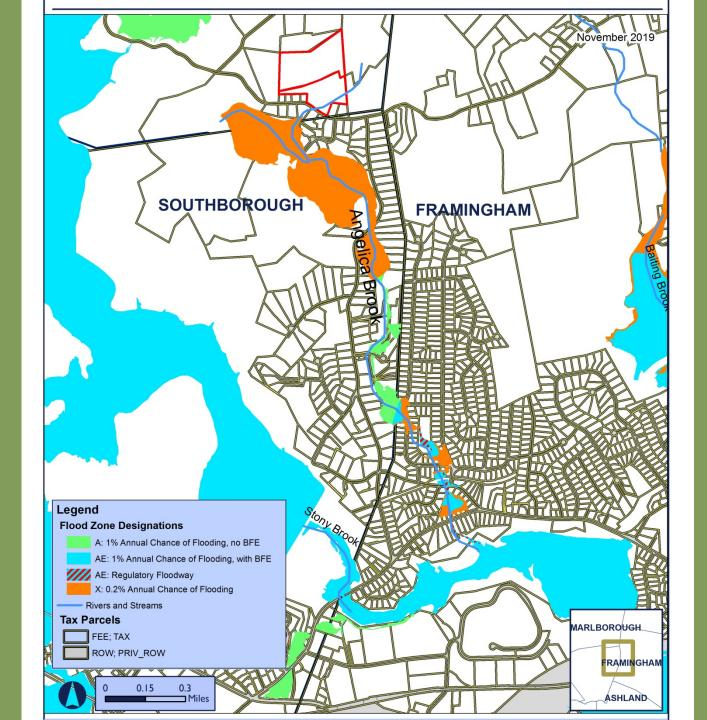
p produced by Sudbury Valley Trustees. Data provided by Office of Geographic and Environmental Information (MassGIS), Commonwealth of Massachusetts Executive Office of Energy and

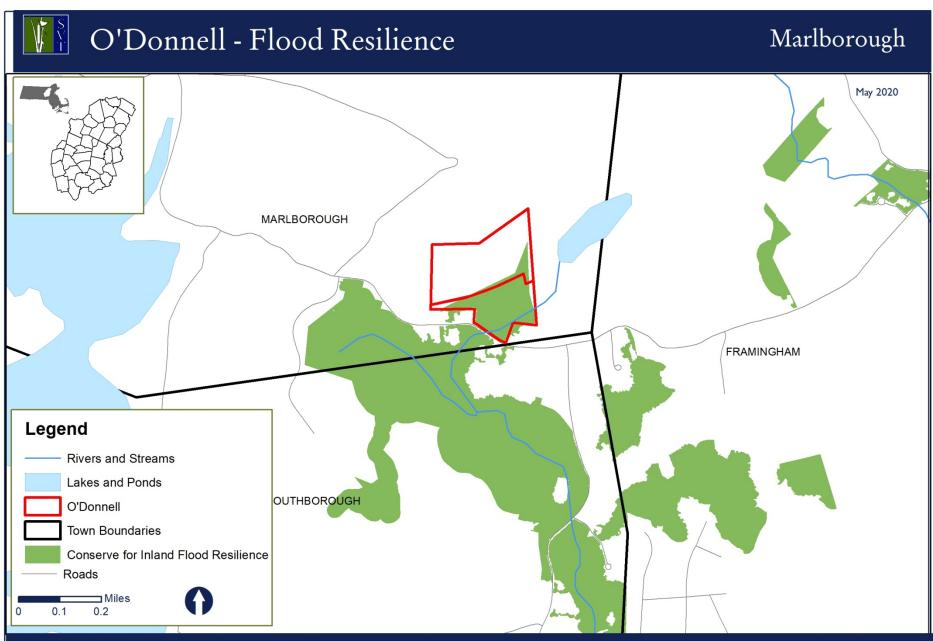
O'Donnell - Flood Hazard

Marlborough



Map produced by Sudbury Valley Trustees. Data provided by Office of Geographic and Environmental Information (MassGIS), Commonwealth of Massachusetts Executive Office of Energy and Environmental Affairs. This map should be used for reference only. Boundary lines are approximate. Sudbury Valley Trustees - 18 Wolbach Road - Sudbury, MA 01776 - 978-443-5588 - web@svtweb.org - www.svtweb.org





Map produced by Sudbury Valley Trustees. Data provided by Office of Geographic and Environmental Information (MassGIS), Commonwealth of Massachusetts Executive Office of Energy and Environmental Affairs. This map should be used for reference only. Boundary lines are approximate.

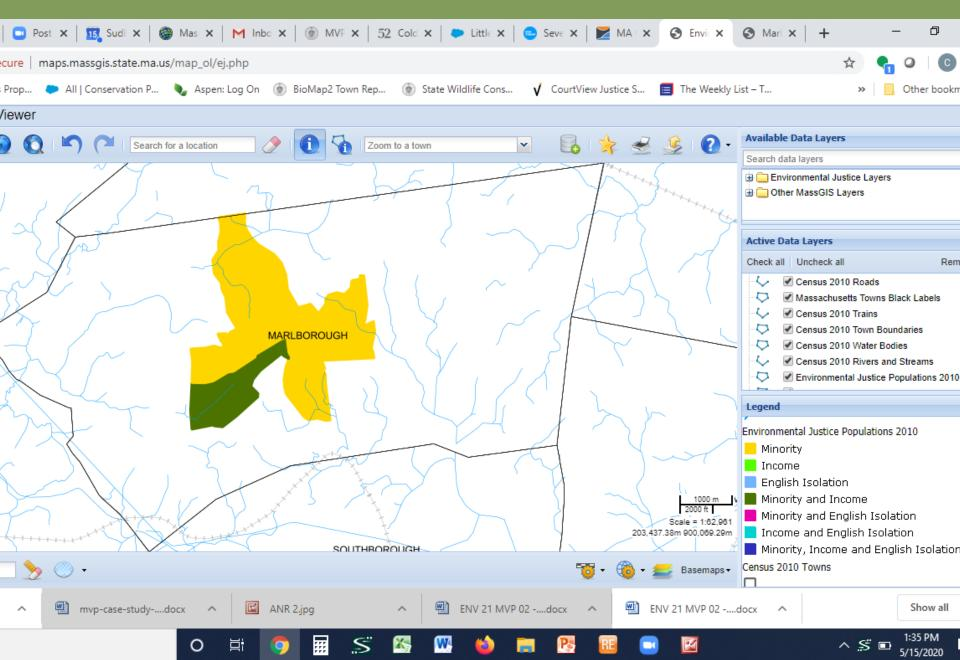
Sudbury Valley Trustees - 18 Wolbach Road - Sudbury, MA 01776 - 978-443-5588 - web@svtweb.org - www.svtweb.org

- Up to 8 points for rationale why project was chosen, what its objectives are, how it will positively impact the site and community and address identified climate change impacts/problems
- Up to 4 points for the degree to which the most <u>up-to-date climate science and data</u> on future conditions have informed prioritization and design of project, including specific reference to climate data utilized.
- Up to 8 points for identifying and describing at least 3-4 environmental co-benefits of the proposed project.

Community Engagement



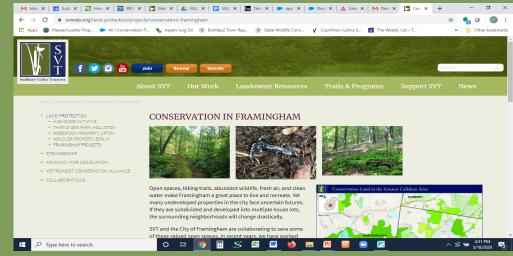
http://maps.massgis.state.ma.us/map_ol/ej.php



Public Involvement and Community Engagement strategies

- Virtual walks
- Member mailings (make sure to translate for non-English speakers)
- Brainstorm other user groups (Mt. bikers, dog walkers, trail runners)
- Inserts in other mailings Town Meeting warrants, tax bills, water bills, etc.





• Social media

Today's Presenters

- Hillary King, MVP Central Regional Coordinator hillary.king@state.ma.us
- Sara Burns, Water Resource Scientist for The Nature Conservancy in Massachusetts sara.burns@tnc.org
- Jessica Dietrich, GIS Manager for The Nature Conservancy in Massachusetts jessica.dietrich@tnc.org
- Christa Collins, Director of Land Protection, Sudbury Valley Trustees
 - ccollins@svtweb.org